

# Cultural Resources in the Department of Defense

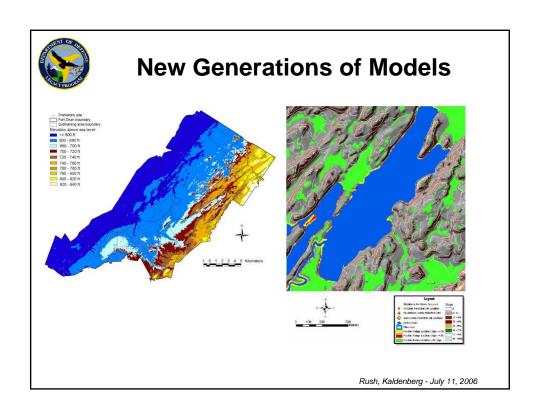
Planning for the Future
Challenges
Issues
Trends
Innovation

Rush, Kaldenberg - July 11, 2006



### **Challenges**


- Evaluating the Thousands of Sites Identified during DoD Inventories – New Generations of Modeling
- Concept of a Site vs Occupation Areas
- Institutionalizing and Recognizing Sound Management Practices
- Improving DoD CRM Networks and Utilizing Expertise
- Working with SHPOs
- Permanent Protection for Significant Sites
- Institutionalizing Positive Native American Relations
- PAOs Good and Bad















#### Issues

• Listing Significant Sites and Structures





- Support for Paleontology
- Where Does Cultural Resources Belong in the Garrison Organization?
- GIS and Data Management Initiatives from Above

Rush, Kaldenberg - July 11, 2006



### Issues



Support for Paleontology



### **Trends**

Requirement to Demonstrate Relevance to Mission

Support



- Alternatives to On Site Mitigation and Data Recovery
- Increasing Emphasis on Heritage Tourism and Outreach
- Bringing Volunteers On Board


Rush, Kaldenberg - July 11, 2006




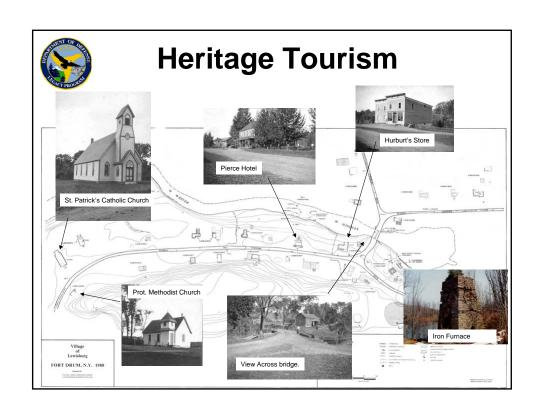
## **Mission Support**



Soldier Photo from Bagdad Entitled "Wish"















### **Innovation**

- Internet, Virtual Touring of Inaccessible Sites
- Remote Sensing
- · Increased Sophistication of GIS and Tools for Modeling
- New and More Technologically Sophisticated Tools





Rush, Kaldenberg - July 11, 2006



### **Innovation**





 Can We Make High Technology Tools More Available to Each Other?

		Innovatio	n
	Title	Hill AFB, Bombing Range	
	Comment	Mosquito Willies	A SAME
	Location (Lat/Lon)		
	Location (UTM)		X
	Datum	NAD 83	
	Elevation	4259 ft	A SE
	Direction	349°	
	Time	09/14/2005 10:28:31 AM	
	Time Zone	(GMT-06:00) Mountain Daylight Time	
	Camera Make	RICOH	
	Camera Model	Caplio Pro G3	
	Original File	RIMG0198.JPG	Rush, Kalo

